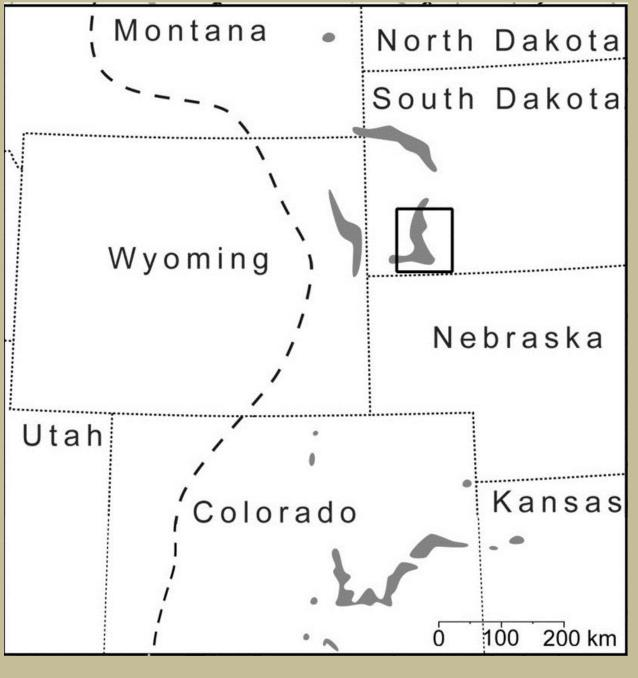


Recently, an abundance of paleo-methane cold-seeps have been recognized within the Late Cretaceous Pierre Shale of the Western Interior Basin, U.S.A.. In an effort to understand the depth at which these methane seeps formed, we examined foraminiferal assemblages from three American Museum of Natural History localities (AMNH) of the upper Campanian (~74 Ma) from the Baculites compressus Zone (AMNH loc. 3528), Baculites cuneatus Zone (AMNH loc. 3545), and the Didymoceras cheyennense Zone (AMNH loc. 3546) in Custer County, South Dakota. The ratio of planktonic to benthic foraminifera (P/B) can be used to estimate water depth of deposition, assuming similarity to present-day conditions, thus the depth of methane seep formation. Foraminiferal species distribution patterns have long been used to determine paleodepth (Van der Zwaan et al., 1990), and it has long been known that the ratio of planktonic relative to benthic foraminifera increases systematically towards deeper waters. The specific values vary geographically, however, because they are influenced by such factors as regional food availability and bottom and pore water oxygenation. Foraminifera from these localities were analyzed to calculate planktonic versus benthic values. We used the P/B formula, Depth = $e^{(3.58718 = (0.03534\% P))}$ (Van der Zwaan et al., 1990), and arrived at an estimate of the approximate depth of formation of the methane cold-seeps as ranging from 100 - 125 m.



Map of the general area of investigation east of the Black Hills, South Dakota.

Samples of shale were collected from AMNH South Dakota methane seep localities and surrounding areas in July 2013. Equal volumes, 100 cm³, of each sample were digested using hot water and a deflocculant. Samples were sieved and the sediment from the 125 micrometer sieve was examined for tests using a microscope

Specimens found were small and rare:

- off 100 125 m.

This depth of deposition of the Pierre Shale has long been debated, Kaufman and Caldwell (1993) argued, based upon stratigraphic investigations, that the paleo-depth at our localities was closer to 200 m. However, Landman et al. (2012) argued that the depth cannot have been greater than ~80 m, based on ammonite morphology. The paleodepth of seep formation as estimated from the planktonic to benthic foraminifera ratio of AMNH locs. 3528, 3545, and 3546 is between 100 - 125 m. between 100-125 m. This depth is somewhat larger than estimated by Landman et al. (2012) based upon ammonite morphology (~80 m), but in fairly close agreement, and shallower than argued by Kaufman and Caldwell (1993), ~200 m.

The paleodepth of seep formation based on planktonic to benthic foraminifera ratio of AMNH locs. 3528, 3545, and 3546 is between 100 - 125 m. This range is close to that (~80 m) estimated by Landman et al. (2012) based on ammonite morphology. Further research is necessary to determine the potential effects of dysoxic bottom waters on benthic populations around methane cold-seeps, and to determine whether foraminiferal populations around seeps contain opportunistic or stress-tolerant or high-food requiring species different from background populations distant from the seeps

References

Bergstresser T. J., and Frerichs, W. E.,, 1982, Planktonic Foraminifera from the Upper Cretaceous Pierre Shale at Red Bird, Wyoming, Journal of Foraminiferal Research 12 (4), 353-361. Mello, J. F., 1971. Foraminifera from the Pierre Shale (Upper Cretaceous) at Red Bird, Wyoming. Geological Survey Prof. Pap. 393-C., 53 p., 7 plates. Kauffman, E. G., & Caldwell, W. G. E. (1993). The Western Interior Basin in space and time. Evolution of the Western Interior Basin: Geological Association of Canada, Special Paper, 39, 1-30. Landman, N. H., Cochran, J. K., Larson, N. L., Brezina, J., Garb, M. P., & Harries, P. J. (2012). Methane seeps as ammonite habitats in the US Western Interior Seaway revealed by isotopic analyses of well-preserved shell material. Geology, 40(6), 507-510.

Van der Zwaan, G. J., Jorissen, F. J., & De Stigter, H. C. (1990). The depth dependency of planktonic/benthic foraminiferal ratios: constraints and applications. Marine Geology, 95(1), 1-16.

FORAMINIFERA OF ANCIENT METHANE COLD-SEEPS AS PALEODEPTH INDICATORS IN THE PIERRE SHALE, SOUTH DAKOTA

Mariya Mego Vela¹, Kimberly C. Meehan², Neil H. Landman³, and Ellen Thomas^{4,5} ¹Hunter College, 695 Park Ave, New York, NY 10065, New York NY, mariya.megovela89@myhunter.cuny.edu; ²The Graduate Center, 365 5th Ave, New York, NY 10016; kim.meehan@outlook.com; ³American Museum of Natural History, Central Park W & 79th St, New York, NY 10024, landman@amnh.org; Yale University, Department of Geology & Geophysics, 210 Whitney Avenue, New Haven CT 06511, ellen.thomas@yale.edu; and ⁵ Wesleyan University, Department of Earth & Environmental Sciences, 265 Church Avenue, Middletown CT 06459, ethomas@wesleyan.edu

Abstract

Materials and Methods

Results

• ~80 tests found in total, at all three seeps localities

• 53 were preserved sufficiently for identification

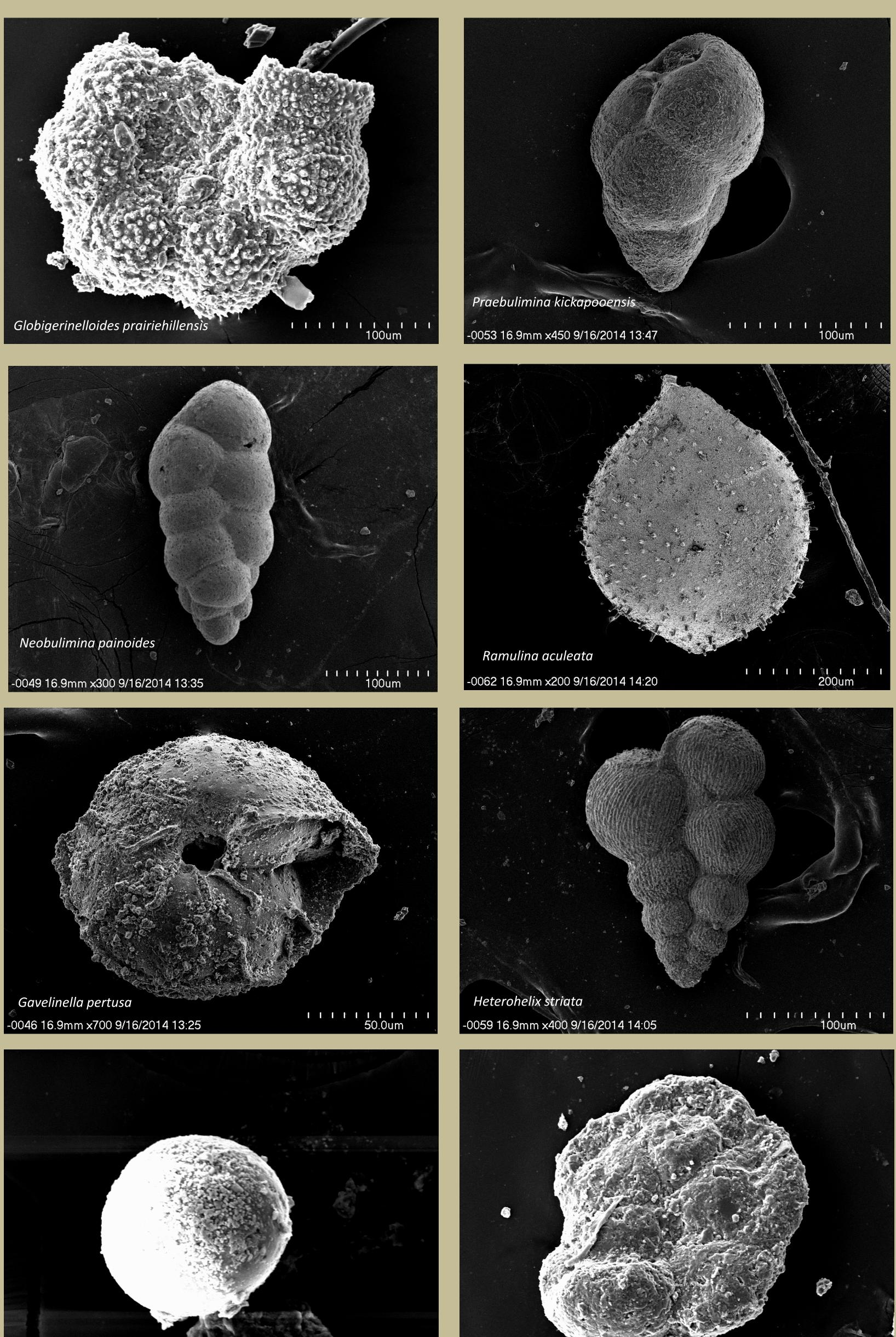
• 40 benthic and 13 planktonic species were recognized

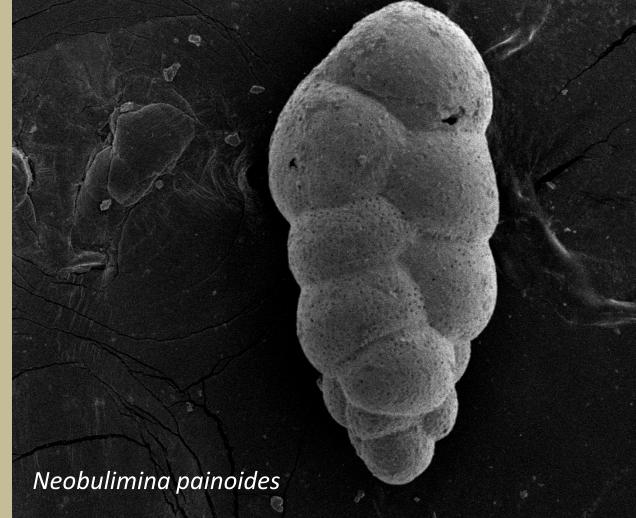
In implementing the Van der Zwaan et al. (1990) equation for P/B


Depth = $e^{(3.58718+(0.03534\%P))}$ we determined that the approximate depth of formation of the seeps in the Western Interior Seaway of Custer County, South Dakota, during the late Campanian was in the range

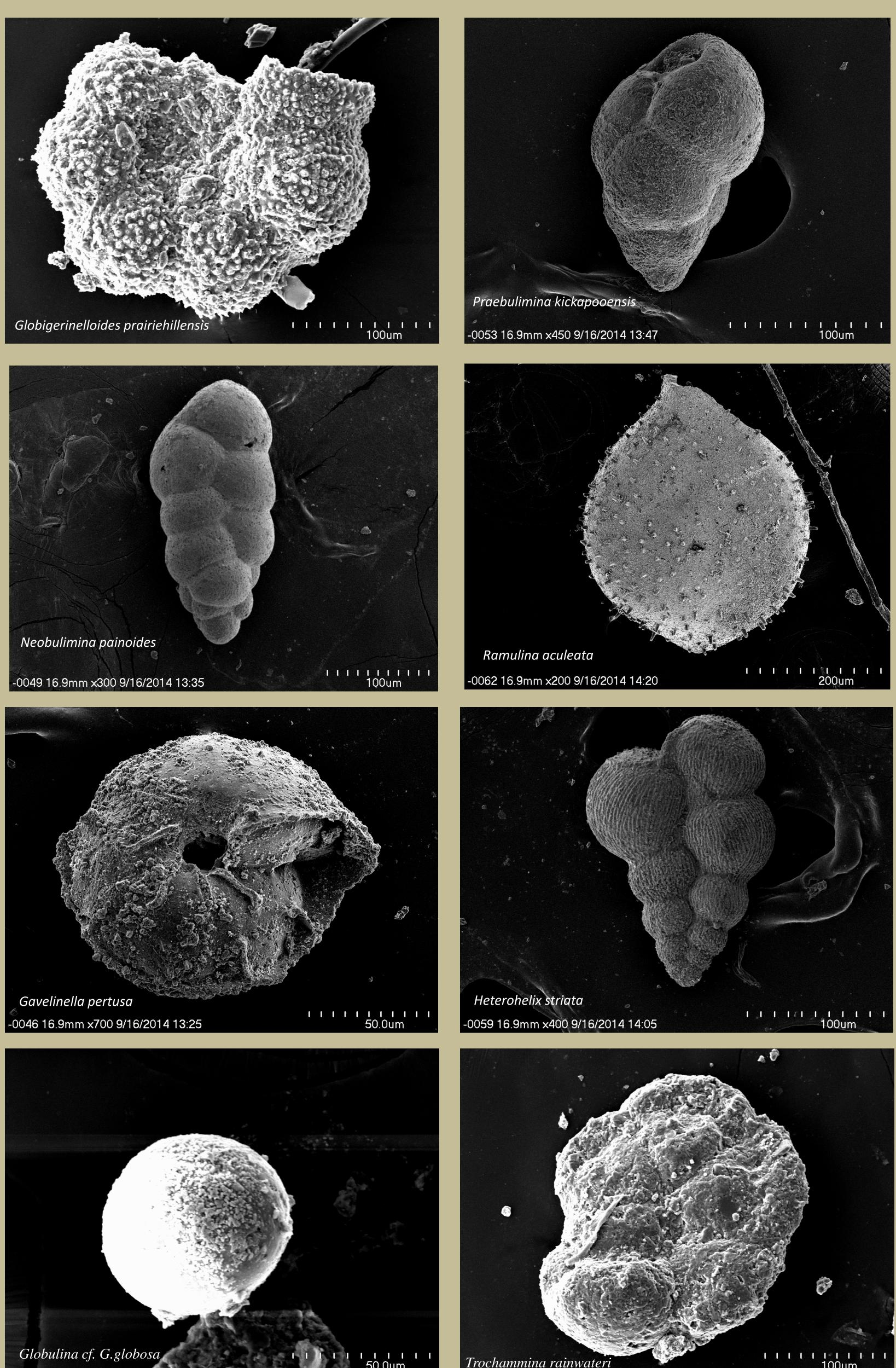
Discussion

Conclusion









Acknowledgements:

We would like to thank Morgan Hill and Henry Towbin of the Microscopy and Imaging Facility at AMNH for assistance with instrumentation, Bushra Hussaini of the Department of Paleontology and the Microfossil Laboratory for assistance with archiving specimens; Amy Jeu, Hunter College Geoscience College Laboratory Technician, for assisting in poster preparation.







