Hunter College-CUNY Geography Department GEOG 101 – Atlas Extra Credit for Exam III Instructions for Extra Credit exercise for Exam 3

The extra credit exercises associated with each third of the course are worth a maximum of **8 points** added to your exam score at the end of each third. As indicated on the syllabus, the number of extra credit points is based on the percent of correct answers. Maximum points are +8.

For Exam 3, the extra credit exercise consists of questions on Location Studies with a focus on Political Geography. Consult Chapter 11 in the textbook (Fig. 11.1: World Political Map) and appropriate maps from a thematic atlas.

All answers are to be placed on the attached answer sheet and returned to me as an <u>MS-Word attachment or PDF.</u>

Please be very careful to place the answers in the correct spaces. Use **UPPER CASE** letters if you hand-write the answers. Be sure to type or print **your name** on the **TOP** of the sheet.

DUE DATE Thursday, May 13, 2021 by 11 PM.

There are 84 questions in Extra Credit III.

- Use the **Answer Sheet on the last page** of this exercise for your responses.
- Be sure to include Your Name at the TOP.
- Type or Clearly Print your answers on the blank answer sheet provided.
- Then do one of the following:
 - Copy and save the exercise as a file; delete all pages except for the answer sheet, save the file and then attach it to a return email to me.
 - > Print the blank answer sheet, fill in the answers. Then scan or photograph the completed answer sheet and send it to me as an attachment or within the body of the email.
 - On your own sheet of page construct a 2-column grid or list. Fill in the answers. Then scan or photograph the completed answer sheet and send it to me as an attachment or within the body of the email.
 - Within the body of an email, type the answers using a 2-column format and send it to me
- Email it to me by 11 PM, May 13, 2021.
- Any answer sheet with a time stamp after 11 PM will not be graded.
- The number of extra credit points earned is based on the percent of correct answers.

GEOG 101 EXTRA CREDIT EXERCISE III

Location Studies

Focus on Political Geography Chapter 11 of the textbook

Consult the textbook and an atlas for the answers to this extra credit assignment. Always use the most detailed maps to find your answers. Place all answers on the sheet found at the end of the exercise and return that page to me by the deadline.

CONSULT THE WORLD POLITICAL MAP IN THE TEXTBOOK or a WORLD POLITICAL MAP FOUND IN ANY ATLAS and appropriate REGIONAL MAPS as needed.

Boundaries are used to mark the territorial limit of a political entity. It is used to designate sovereignty and encloses the area ruled by a legal code. The role of a boundary depends on the situation between adjoining units.

1. 2. 3. 4. 5.	ate the numb Brazil Chad Oman Slovakia Tajikistan Turkey	(a) eig (a) five (a) for (a) thr (a) for (a) for	(b) (e) (b) (e) (b) (e) (b) (e) (b) (l) (l) (l)	ing comme ten six two four five six	(c) two (c) sev (c) thru (c) five (c) six (c) eig	elve ven ee e	ach of the following.
	What nation	lalawi n borders	b) Tanzan	ia c) Ma tswana ar	ali nd Mozar	d) South Suda mbique? d) Malawi	an
Cons	ult a United	States po	olitical map	in an any	/ atlas.		
9.	Which state a) N	borders laine	on only one b) Alaska	e other sta c) Flo		d) California	e) Rhode Island
10	portion of its	s political				_	itude or longitude as a e) New Jersey
11	each other, a) K	with which entucky a	h states do	both of the c) Ark	h <mark>em sh</mark> a kansas a	ight other state I re borders? Ind Mississippi Ind Kentucky	es. Besides bordering or
12	. In only one Which state a) U	does <u>NC</u>		others at	that poir	nt?	other at the same point. e) New Mexico
13		State is the RUE	e only state b) FALSE	to borde	r upon a	Great Lake <u>an</u>	<u>d</u> an ocean.
	. Name a co ı		untry of Afri		world po	olitical map . i d) Sie	rra Leone

	15. Name	a fragmented country	of Asia.			
		a) Saudi Arabia	b) Malaysia	c) Vietnam	d) Pakistan	
	16. Name	a landlocked country				
	47 11	a) Japan	b) Laos	c) Myanmar	d) North Korea	
	17. Name	a prorupted country of		a) Maraaaa	d\ Cudon	
	10 Nama	a) Namibia	,	c) Morocco	d) Sudan	
	IO. Name	an elongated country a) Norway	b) Iceland	c) Greece	d) Belarus	
So	metimes c	ountries exist under	unique physic	al conditions		
		grad Oblast is a				
		a) enclave	b) exclave			
	20. Lesoth	no is a of Sou	th Africa.			
		a) enclave	b) exclave			
	21. Which	ministate is NOT four		a) A m d a mma	d) Dolovi o) C	San Marina
	22 \//biob	a) Liechtenstein are the only two Centr	b) Monaco		d) Palau e) S	
	ZZ. VVIIICII	a) Belize and Mexico				oasume?
		b) Panama and El Sa				
		•		•		
Wa		and especially fresh			nportant political s	ignificance.
	23. The Pa	anama Canal connects				0
		a) Gulf of Mexico	b) Red Sea	c) Pacific Oce	ean d) Atlantic	Ocean
	24. Which	countries share the lo	wer part of the	Ganges River	before it enters the	sea?
		a) India and Nepal				
		b) India and Banglade				
	25 Even t	hough the Plack Coo is	o on internation	al bady of wat	or Turkov controlo	acces to and
		hough the Black Sea is orts of all the countries				
	throug		s bordering on t	inc black oca i	occause shipping he	as to pass
	unoug	a) Kattegat & Skageri	rak c) Cas	pian Sea		
		b) Suez Canal		porus & Darda	nelles	
	00 11					
		of the body of water th		ily important to	the snipping lanes	between the
	maian	Ocean and the South a) Torres Strait		it of Hormuz		
		b) Strait of Malacca		it of Gibraltar		
		b) Chair of Maiacoa	a) Cira	in or Olbranar		
Lar		bodies of water are s				
	27. Which	one does NOT have a		• •		
	00 \\/\!-!-	a) Aral Sea	b) Lake Victor			ake Chad
	28. Which	of the Great Lakes of				
		a) Lake Ontario b) Lake Michigan	c) Lake Hurond) Lake Super		e Elle	
		b) Lake Michigan	d) Lake Ouper	101		
		g rivers flow through				
ber		ies each river encou				er empties.
	29. The Z a	ambezi River begins in				
	20 hafara	` '	(b) five countr	ies (c) sev	en countries	
	ou. belore	emptying into the (a) Gulf of Guinea	(h) Mediterran	ean Sea (a)	Mozambique Chanr	nel
		(a) Juli of Juli Ed	(b) Mediterial	iodii oca (c)	mozambique Onam	101

31. The <u>Indus River</u> begins in Cl(a) two countries32. before emptying into the		then is in col countries		n nt countries
(a) Arabian Sea	(b) Bay	of Bengal	(c) And	laman Sea.
33. The <u>Parana River</u> begins in I (a) two countries		nd then is in co countries		ith countries
34. before emptying into the (a) Atlantic Ocean	(b) Cari	ibbean Sea	(c) Pac	ific Ocean.
Over the years, independent islandence.	d group	s that becam	ne colon	ies <u>regained</u> their independ-
35. Which of the following Caribb				
36. Which of the following South	nt Croix Pacific i uatu	slands IS NO	adeloupe T an ind w Caledo	ependent country?
Some overseas areas have been in official territories. Match the political states of the a) United States of Art b) Republic of France	cal unit nerica	with its hom	e base. f the Net	herlands
38. Northern Marianna Islands a) United Kingdom b) Republic of France	-	of the c) Kingdom o d) United Stat		
39. Curaçao is part of the a) United Kingdom b) Republic of France		c) Kingdom o d) United Stat		
40. Canary Islands are a part of a) United Kingdom b) Kingdom of Spain		c) Kingdom o d) Republic o		
Match the capital city with the cou 41. Bulgaria's capital city is	intry.			
a) Nassau b) Gaborone	c) Sofia	d) Mai	nama	e) Ouagadougou
42. Bahrain's capital city is a) Nassau b) Gaborone	c) Sofia	d) Ma	nama	e) Ouagadougou
	c) Sofia	a d) Mai	nama	e) Ouagadougou
44. Burkina Faso's capital city is a) Nassau b) Gaborone	c) Sofia	a d) Mai	nama	e) Ouagadougou
Annexation refers to the action what 45. This action is defined as a an an an an an an analysis formal purchase. b) formal purchase. c) mutually agreed upon an analysis secession by the people.	merger		es away	the sovereignty of another.

46. In 2014 Russi a) Turkey	a annexed the Crime b) Crimea	ean Peninsula fro c) Ukraine	om d) Romania	e) Poland
	wing countries have a Britain b) Bolivia	annexed territory c) Morocco	between 1900 d) Germany	and the present except e) Israel
48. Which area of c) Texas	the United States wa b) Hawaii	as NOT an anne c) California	xation? d) Alaska	e) Guam
nic, cultural and/or p 49. All of the follow	political reasons. wing countries were <u>can</u> political units EXCE	once unified but	_	ecause religious, eth- ally divided into sepa- e) Thailand
50. All of the follounits EXCEP		,	e divided into t	wo or more sovereign
a) Yen	nen b) Germany	c) Tanzania	d) New Zealar	nd e) Vietnam
Match the political u 51. Senegal, Sey a) Por	chelles and Madaga		nce under the indicate displays in the indicate displays and included displays and indicate displays and indica	
52. Mongolia, Al l a) Por	bania and Bulgaria v tugal b) Spain	were all once un c) France	der the influend d) Netherland	
53. Goa, Macau a) Por	and São Tomé were tugal b) Spain	all once under t c) France	he influence of: d) Netherland	
seabed areas up to	c Zone Agreement (200 nautical miles f narrow water areas	1982) allows a or rom its coastlir containing inte	country to claine, including is rnational ship	r m ocean surface and slands. Areas of over- ping lanes could result
a) US <i>i</i>	Strait is a potential co A and Bahamas oa and Haiti		and Puerto Rico	
a) US <i>i</i>	anks is a potential co A and Canada A and United Kingdon	c) USA and Ic	eland	etween
56. The Strait of a) Rec	Hormuz is a potentia I Sea b) Gulf of Gu			oping oil from the ersian Gulf
	apan is a potential co e economic interests b) 4 c) 5 d) 6	in that area?	e countries bor	dering it. How many
ing in and out				and Russian forces mov- ack Sea

WORLD CONFLICTS FOR INDEPENDENCE, AREA CONTROL AND SELF-DETERMINATION. Centripetal and centrifugal forces are always at work as a group or groups of people seek to unify under its own banner or break away from the control of others (see section in the text-book for explanations and map below for locations). One of the chief reasons for conflict is the wish of a nation of people to govern themselves. The Kurds and Basques are among the more well-known groups trying to resolve their "stateless nation" situation, but there are many others around the world.



In the following questions, match the group with the conflict area.

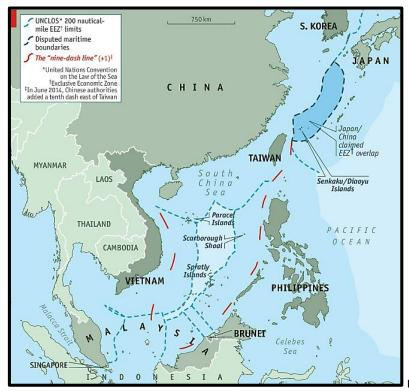
- 59. The Mai-Mai Rebels in Central Africa want to turn which area into an independent nation?
 - d) Rwanda
- b) Katanga
- c) Wakanda
- d) Djibouti
- **60.** The **Sahrawi Nationalists** in Western Sahara are fighting for an independent state in an area now controlled by
 - e) Algeria
- b) Tunisia
- c) Morocco
- d) Ethiopia
- **61.** The **Baluchi Nationalists** are fighting for an independent state in Southwest Asia that includes parts of
 - a) India and China
 - b) Yemen and Oman
 - c) Pakistan and Iran
 - d) Myanmar and Bangladesh

TERRITORIAL CLAIMS and GEOPOLITICS

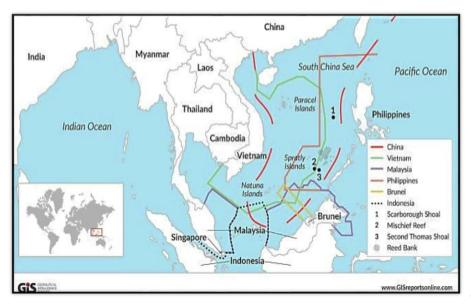
Colonialization and empire building by European countries from the 1400s-1800s and the Cold War between the United States and the Soviet Union in the 20th century were examples of this. In the 21st century China's push to establish its influence in the South China Sea and the Indian Ocean basin have important geopolitical implications. India, which considers the Indian Ocean its sea, has been so concerned as to establish its own outposts away from its shores. Consult the following maps for the next 6 questions. Review sections in textbook Chapters 11 and 12 to gain insight to the following current events issues.



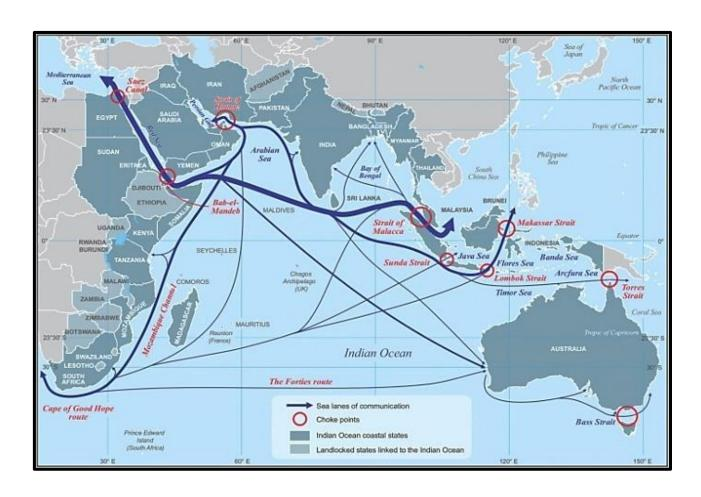
Territorial claims in ocean areas beyond the 200-mile limit, as well as the establishment of coastal outposts far from a country's homeland base, have caused conflicts in the past and have the potential to upset balances of power and spheres of territoriality.

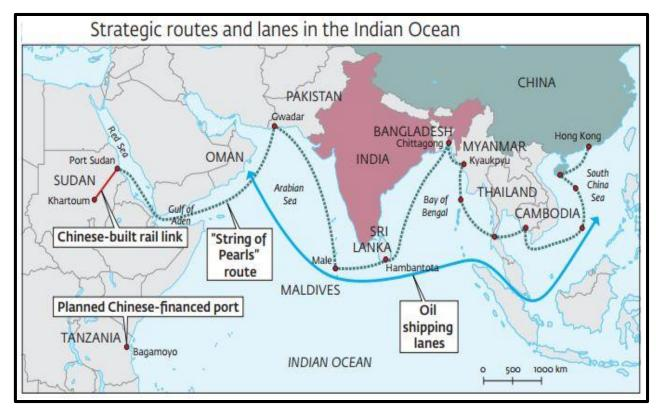


Exclusion Economic Zones (EEZ)



Tangled web in the South China Sea





- **62.** The conflict zone of the South China Sea (see maps above) has been enhanced by the creation and occupation of artificial islands built over reefs by
 - a) Brunei
- b) Malaysia
- c) Vietnam
- d) China
- e) Philippines
- 63. The "tangled web" in the South China Sea (see maps above) refers to
 - a) Overlapping political boundaries
 - b) Too many tankers and freighters in the shipping lanes
 - c) Diverse ethnicity of the nations
 - d) Pollution from rivers emptying into the sea.

GEOECONOMICS

China's "String of Pearls" maritime plan creates a series of strategically connected geopolitical focal points in the Indian Ocean and South China Sea where its economic interests may be enhanced by both a strong economic and military presence. The String of Pearls Plan was followed by the Belt and Road Initiative which involved the building of infrastructure development and investments round the world. The "Belt" refers to overland road and railroad connects and "Road" refers to sea route connections (ports and facilities) first identified in the String of Pearls Plan.

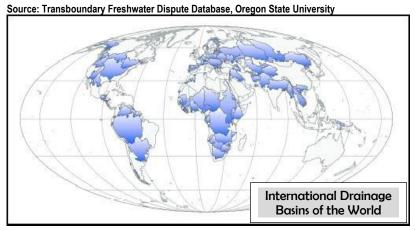
- **64. China's interest** in the Indian Ocean basin may be in part because the major shipping lanes linking Chinese ports to ports in Europe, Africa, South Asia and Australia pass through the region.
 - a) TRUE
- b) FALSE
- 65. The "choke points" (circled areas on p. 8) are important because they designate areas
 - a) of poorest air quality
 - b) through which ships must pass to go between the Indian and Pacific oceans.
 - c) that cannot handle the volume of maritime trade
 - d) of shipping canals where tolls are charged for transit.



- **66.** The combined aspects of the Belt and Road Initiative gives China the flexibility to access world markets (both for selling and purchasing products) by using any one of several routes available in the transportation network that they created.
 - a. TRUE
- b) FALSE
- **67.** China's investment in upgrading the infrastructure of less wealthy countries (port facilities, railroad lines, highways, airports and storage and distribution terminals) is just an attempt to establish "innocent passage" through independent countries for the purpose of world trade and there is no geopolitical strategy involved to gain influence locally.
 - b. TRUE
- b) FALSE

INTERNATIONAL RELATIONSHIPS and COOPERATION

The map below shows the 261 international drainage basins of the world. An international basin is composed of all territory contributing water to a stream that has at least one tributary crossing an international boundary. Some countries control source areas (headstreams), others share use of the river for mutual benefit, some divert water for their own use, and some are designated as international waterways with freedom of innocent passage.



(eat rivers of So heir headwater		ıs, Ganges, Bra	ahmaputra, Irra	awaddy and Mekong - all
		Nepal	b) Afghanistan	c) Chir	na d) Kaz	zakhstan
(is Europe's m o Volga	ost internation b) Rhine	al river touchii c) Tha		t number of countries? nube
7	and Pa	dam spans an araguay? Itaipu	international riv	er border and c) Tarb		pelectric power to Brazil
7	7 1. Which ume o	dam may spar	•	al incident invo ver?	,	dependence on the vol-
7	the US a) b) c)	and Canada, link between (canal linking t series of chan	is a Quebec and Ala he Atlantic Oce	aska across the an at NYC with allowing ocear	Arctic Ocean Montreal on t	I waterway maintained by the St. Lawrence River to reach the Great Lakes
	73. Internations			lished to repla	ce the governii	ng legitimacy of member
7	tion to	ational organiza larger non-mei TRUE		lished to make	small membe	r nations stronger in rela
7		of the following Spain	g is NOT a men b) Poland	nber of the EU c) Romania	- European Ur d) Latvia	nion? e) Switzerland
7		of the following Iceland	g is NOT a men b) Ireland	nber of NATO - c) Portugal	North Atlantic d) Slovenia	Treaty Organization? e) Estonia
7		of the following Belize	g is NOT a men b) Bermuda	nber of the OA c). Barbados		on of American States? e) Bolivia
7	Counti	ries?			_	of Petroleum Exporting
=	,	Iran	b) Nigeria	c) Egypt	•	e) Saudi Arabia

FOCUS SECTION: The **Mekong River Basin of Southeast Asia** is one of the world's most ecological diverse areas and is a life-line for about 70 million people, providing freshwater for drinking and irrigation, fish and fertile farmland. The headstreams of the Mekong rise on the Tibetan Plateau in China. The Upper Mekong flows in narrow gorges before leaving the plateau. The Lower Mekong flows through a flood plain supporting agriculture and fishing. The Mekong enters the sea through many distributaries that have created the extensive fertile and low-lying Mekong Delta. Freshwater flow throughout this region is essential to the basin's ecological health and to the economy of the countries within it. The **Mekong River Commission** is made up of four of the six countries that have territory within the basin.

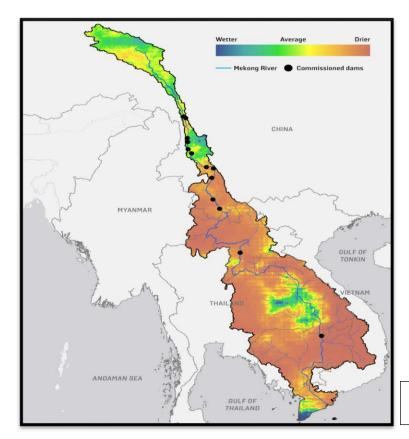
To answer the next 6 questions, consult the following articles about the environmental and economic situations within the basin; also see the maps on the next page.

http://www.mrcmekong.org/assets/Publications/SOBR-Summary-06Feb2020.pdf https://www.nytimes.com/2019/10/12/world/asia/mekong-river-dams-china.html https://www.nytimes.com/2020/02/15/world/asia/mekong-river-dams-thailand.html

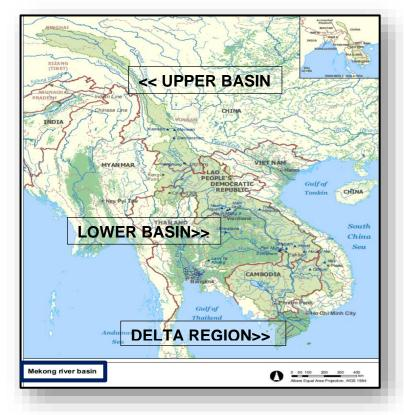
Links to articles:

http://www.mrcmekong.org/

				rld/asia/china-m		<u>.html</u> astating-mekong-river/
	The n		s built along the	entire length		
80.		umber of dams 1 dam		Mekong River c) 11 dams		d in China is
81.	Mekon	n country is not ng River Basin? Vietnam	•	Chinese contro c) Thailand		of freshwater into the e) Cambodia
82.	riencin	ding to the aver ng wetter than υ TRUE			e Mekong Rive	r Basin is currently expe
83.	vent sa		disrupting food			Basin is needed to pre- the Lower Mekong Basir
84.	headstall of the all o	treams of the Ne following ex	Mekong River o cept om the Chinese emote sensing e UN FAO.	n the economic e Foreign Minis satellites	es of downstrea	d and released in the am countries is verified by



Mekong River Basin water situation in 2019



Exercise ©AFG 0521

GEOG 101 SPRING 2021 ANSWER SHEET FOR EXTRA CREDIT III

Type or clearly hand-print your answers in the spaces provided.

Copy or scan the answer sheet. ATTACH the file to an email addressed to: agrande@hunter.cuny.edu no later than 11 PM Thursday, May 13, 2021

YOUR NAME: ____ GEOG 101-02 Extra Credit III

QUESTION NUMBER	ANS.	QUESTION NUMBER	ANS.	QUESTION NUMBER	ANS.	QUESTION NUMBER	ANS.
1		22		43		64	
2		23		44		65	
3		24		45		66	
4		25		46		67	
5		26		47		68	
6		27		48		69	
7		28		49		70	
8		29		50		71	
9		30		51		72	
10		31		52		73	
11		32		53		74	
12		33		54		75	
13		34		55		76	
14		35		56		77	
15		36		57		78	
16		37		58		79	
17		38		59		80	
18		39		60		81	
19		40		61		82	
20		41		62		83	
21		42		63		84	